THE MISSISSIPPI EMERGENCY MANAGEMENT AGENCY'S

DISASIFIED GUIDE









TABLE OF CONTENTS

- PLAN AND PREPARE
- **8** HURRICANES
- 14 SEVERE STORMS
- 20 ADDITIONAL HAZARDS
- 26 AFTER THE STORM
- 33 CONTACTS



PLAN AND PREPARE





IN A DISASTER, IT MAY BE AS LONG AS 72 HOURS BEFORE FIRST RESPONDERS ARE ABLE TO ASSIST YOU. YOU SHOULD BE PREPARED TO SURVIVE FOR A MINIMUM OF 3 DAYS WITH YOUR OWN DISASTER SUPPLY KIT

BUILD A DISASTER SUPPLY KIT



3 DAY SUPPLY OF NON-PERISHABLE FOOD



3 DAY SUPPLY OF BOTTLED WATER



FLASHLIGHT



PORTABLE RADIO



EXTRA BATTERIES



PHONE CHARGER



FIRST AID KIT & MEDICATION



EXTRA CASH



PET FOOD & SUPPLIES



FACE MASKS



PERSONAL HYGIENE ITEMS



IMPORTANT DOCUMENTS



— THINGS TO CONSIDER WHEN — BUILDING YOUR DISASTER SUPPLY KIT

- EACH PERSON SHOULD HAVE ONE GALLON OF WATER PER DAY
 - A family of four should have at least 12 gallons of water on hand to last three days. If you have pets, make sure to include extra water for them.
- PACK ENOUGH FOOD TO COVER BREAKFAST, LUNCH AND DINNER FOR EACH PERSON IN YOUR FAMILY FOR AT LEAST THREE DAYS
- IF YOU HAVE A SMALL CHILD, PETS, A SPECIAL DIET OR ANY SPECIAL MEDICAL NEEDS, TAKE THAT INTO ACCOUNT WHEN BUILDING YOUR KIT
- USE A WATERPROOF BAG TO STORE IMPORTANT DOCUMENTS
- STORE EVERYTHING IN A SINGLE BIN TO KEEP YOUR DISASTER SUPPLY KIT ITEMS TOGETHER

SCAN THE QR CODE TO WATCH MEMA'S DISASTER SUPPLY KIT VIDEO



DEVELOP A COMMUNICATION PLAN

ESTABLISH A WAY TO GET IN TOUCH WITH LOVED ONES

ARE YOU

DESIGNATE AN EMERGENCY MEETING PLACE IN THE EVENT YOUR FAMILY BECOMES SEPARATED

READY?

- APPOINT A FRIEND OR FAMILY MEMBER WHO IS NOT AFFECTED BY THE STORM TO BE A POINT OF CONTACT
- HAVE A WAY TO RECEIVE THE LATEST WEATHER UPDATES

DISASTER PLANNING FOR THOSE WITH DISABILITIES

WHAT YOU MAY NEED:

- AT LEAST A WEEK-LONG SUPPLY OF PRESCRIPTION MEDICATION
- A COMPLETE LIST OF ALL MEDICATIONS
 WITH DOSAGE AND ALLERGIES



- DESCRIPTIONS OF REQUIRED ACCOMMODATIONS, MEDICAL CONDITIONS AND/OR FUNCTIONAL NEEDS
- COPIES OF MEDICAL INSURANCE AND MEDICARE CARDS
- EXTRA WHEELCHAIR BATTERIES AND/OR OXYGEN
- CONTACT INFORMATION FOR DOCTORS AND FAMILY MEMBERS WHO SHOULD BE NOTIFIED IF YOU'RE HURT
- HANDHELD ELECTRONIC DEVICES WITH HEADPHONES TO DECREASE AUDITORY DISTRACTIONS



DISASTER PLANNING FOR PETS



INCLUDE TRASH BAGS, CLEANING PRODUCTS, A LEASH AND PET FOOD TO YOUR DISASTER KIT





HAVE YOUR PET WEAR A COLLAR WITH IDENTIFICATION & RABIES TAGS



HAVE A CRATE AVAILABLE



MAKE COPIES OF IMPORTANT DOCUMENTS FROM YOUR VETERINARIAN



PREPARE YOUR HOME FOR A NATURAL DISASTER

TRIM TREES



Cut back tree limbs and branches so that they don't snap off in a windstorm and land on your home or a power line

INSPECT YOUR ROOF



Check your roof for damaged areas that may need to be repaired or replaced

CHECK WINDOWS AND DOORS



Ensure all windows and doors are sealed properly

CLEAN GUTTERS



Remove debris from gutters and downspouts so that rain can flow freely off of your roof

INSURANCE

- REVIEW YOUR INSURANCE POLICY TO MAKE SURE YOU HAVE ADEQUATE COVERAGE AND THAT YOU KNOW YOUR DEDUCTABLE
- MAKE A PROPERTY INVENTORY LIST OF YOUR VALUABLES, FURNITURE, ELECTRONICS, ETC. AND TAKE PICTURES
- HAVE COPIES OF IMPORTANT DOCUMENTS LIKE INSURANCE POLICIES, MORTGAGES AND TITLES IN YOUR DISASTER SUPPLY KIT
- A STANDARD HOMEOWNERS INSURANCE POLICY DOES NOT COVER FLOOD DAMAGE!

We encourage homeowners to purchase flood insurance separately





PREPARE FOR PROLONGED POWER OUTAGES

TIPS BEFORE THE STORM



TAKE TIME TO FULLY CHARGE YOUR CELL PHONE

A portable phone charger is a great resource to have when the power goes out. If you have one, make sure it is fully charged as well.

HAVE BATTERIES AND FLASHLIGHTS ON HAND



Provide a flashlight to every member of your household



HAVE A PLAN FOR HOW YOU WILL USE MEDICAL DEVICES POWERED BY ELECTRICITY

DETERMINE AN ALTERNATE WAY TO KEEP REFRIGERATED MEDICATIONS COLD





STOCK UP ON NON-PERISHABLE FOOD AND WATER

MAKE SURE YOU HAVE CASH ON HAND



TIPS AFTER THE STORM

KEEP FREEZERS AND REFRIGERATORS CLOSED

A refrigerator can keep food cold for about 4 hours and a full freezer will keep the temperature for about 48 hours. Use coolers with ice if necessary.

- ONLY USE GENERATORS OUTDOORS
- DO NOT USE A GAS STOVE TO HEAT YOUR HOME
- DISCONNECT ELECTRONICS TO PROTECT FROM SURGES
- STAY AWAY FROM FALLEN POWER LINES

NATIONAL WEATHER SERVICE OFFICES ACROSS MISSISSIPPI

WHICH OFFICE COVERS YOUR COUNTY?



HURRICANES



5 HURRICANE HAZARDS



WINDS from hurricanes can exceed 150 mph depending on the strength of the storm and can cause major damage to buildings and uproot trees.

STORM SURGE is water pushed ashore by the winds of a tropical cyclone. During Hurricane Katrina, the recorded storm surge in Mississippi was over 27 feet.





INLAND FLOODING is a result of heavy, persistent rain from a hurricane. It can occur far from the coast and long after landfall.

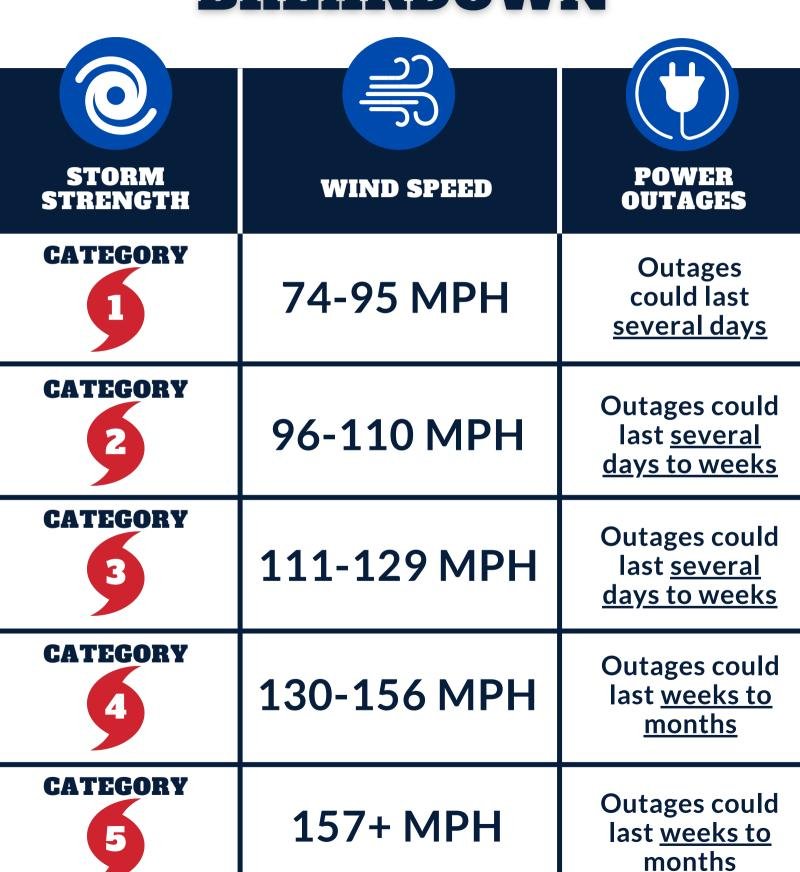
TORNADOES are commonly spawned by landfalling hurricanes. These tornadoes develop very quickly and can result in damage far away from the center.





RIP CURRENTS are strong channels of water flowing away from the shore and can develop even when a tropical system is hundreds of miles offshore.

SAFFIR-SIMPSON SCALE — BREAKDOWN ——



WATCHES & WARNINGS FOR TROPICAL SYSTEMS



ISSUED 48
HOURS AHEAD
OF ANTICIPATED
ONSET

ISSUED 36
HOURS AHEAD
OF PREDICTED
ONSET

WATCH

WARNING

STORM SURGE:

Life threatening inundation from rising water moving on shore

STORM SURGE WATCH

<u>POSSIBILITY</u> OF LIFE-THREATENING STORM SURGE

STORM SURGE WARNING

LIFE-THREATENING STORM SURGE IS EXPECTED

TROPICAL STORM:

A tropical cyclone with sustained winds ranging from 39-73 mph

TROPICAL STORM WATCH

TROPICAL STORM CONDITIONS ARE POSSIBLE

TROPICAL STORM WARNING

TROPICAL STORM CONDITIONS ARE EXPECTED

HURRICANE:

A tropical cyclone with sustained winds greater than 74 mph

HURRICANE WATCH

HURRICANE CONDITIONS ARE POSSIBLE

HURRICANE WARNING

HURRICANE CONDITIONS ARE EXPECTED

FOLLOW

FOLLOW INSTRUCTIONS FROM LOCAL OFFICIALS!

ACTIONS:

- Prepare your home
- Review your evacuation plan
- Organize your disaster preparedness kit
- Stay up to date with the weather forecast

ACTIONS:

- Finish storm preparations
- Evacuate if directed by local officials
- Make sure your disaster preparedness kit is ready to go

EVACUATION TIPS

BEFORE

- KNOW WHERE YOU WILL GO WHETHER IT IS A FAMILY MEMBER'S HOUSE, A SHELTER OR A HOTEL
- REVIEW YOUR PRIMARY EVACUATION ROUTE AND HAVE A SECONDARY ROUTE PLANNED JUST IN CASE (an evacuation map can be found on page 36)
- MAKE ARRANGEMENTS FOR YOUR PETS
 *Pets are NOT allowed in most shelters
- SEEK INFORMATION FROM LOCAL OFFICIALS REGARDING ROAD CLOSURES AND ADDITIONAL EMERGENCY INFORMATION
- FILL UP YOUR GAS TANK AND HAVE CASH ON HAND

ON THE ROAD



A GPS may misdirect you to roads that are closed

TUNE TO LOCAL RADIO STATIONS FOR EMERGENCY INFORMATION UPDATES

FM Radio Stations:

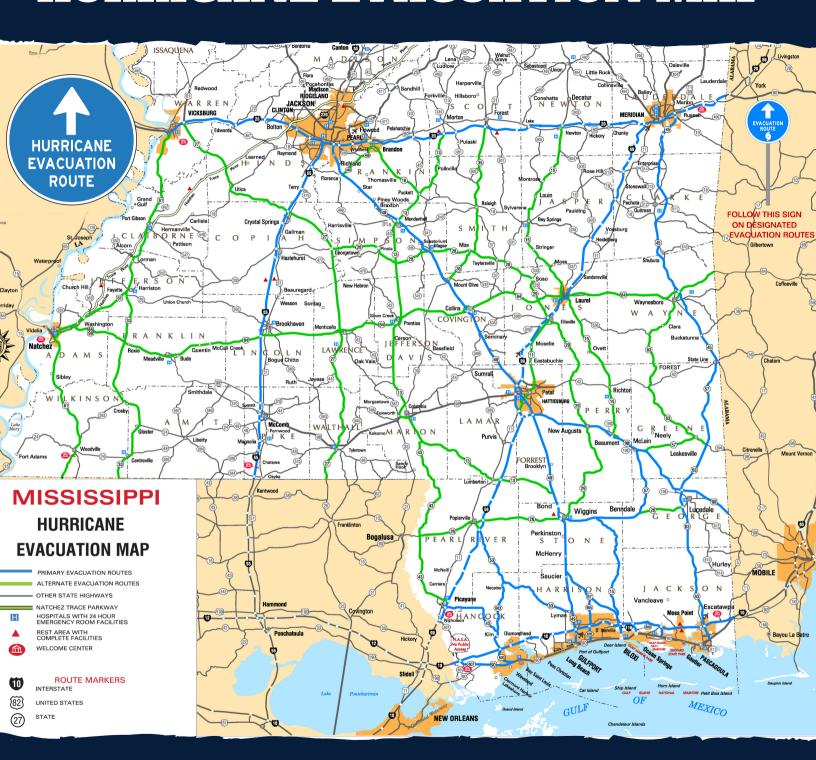
- Biloxi 90.3
- Bude 88.9
- Meridian 88.1
- Jackson 91.3
- Greenwood 90.9



TAKE YOUR TIME AND BE PATIENT!



MISSISSIPPI'S HURRICANE EVACUATION MAP





DOWNLOAD the FREE MDOT Traffic Mobile App from the App Store or Google Play

SEVERE STORIS



SEVERE STORM HAZARDS



A TORNADO is a violent rotating column of air that can have wind speeds over 200 mph. Tornadoes can destroy buildings, flip cars, and create deadly flying debris.

LIGHTNING is a giant spark of electricity that occurs in all thunderstorms. On average, the United States experiences about 25 million lightning strikes a year.





HAIL is a type of precipitation consisting of solid ice that forms inside severe thunderstorms. Hailstones can be as small as a pea or as large as a grapefruit.

FLASH FLOODING is caused by heavy or excessive rainfall in a short period of time. Six inches of fast-moving water can knock a person off his or her feet.





DAMAGING WINDS that are not associated with rotation are called 'straight-line' winds and can exceed 100 mph. Straight-line winds can be just as destructive as tornadoes.

FLOOD SAFETY TIPS

PREPARING BEFORE -

NOW YOUR AREA'S FLOOD RISK Determine your flood risk by visiting www.msc.fema.gov or scan the QR code



► IF YOU LIVE IN A FLOOD-PRONE AREA, PURCHASE FLOOD INSURANCE

Flood insurance is NOT included in your homeowner's policy

- TAKE PHOTOS OF IMPORTANT POSSESSIONS
- CLEAN YOUR DRAINS & GUTTERS REGULARLY



TURN ON YOUR CELL PHONE'S WIRELESS EMERGENCY ALERT NOTIFICATIONS

STAYING SAFE DURING

- HEED EVACUATION ORDERS FROM LOCAL OFFICIALS
- STAY UP TO DATE WITH THE LATEST WEATHER FORECAST
- **DON'T TOUCH ELECTRICAL EQUIPMENT IF IT IS WET**
- NEVER DRIVE THROUGH FLOODED WATERS AND AROUND BARRICADES!





SEVERE THUNDERSTORM — RISK CATEGORIES —

STAYING AHEAD OF THE STORMS

SEVERE RISK CATEGORIES

DEFINITION OF RISK POSSIBLE HAZARDS

LEVEL 1 'MARGINAL' RISK ISOLATED SEVERE THUNDERSTORMS ARE POSSIBLE

- Winds 40-60 mph
- Hail up to 1"
- Low tornado risk

Limited in duration

LEVEL 2 'SLIGHT' RISK SEVERE
THUNDERSTORMS
ARE POSSIBLE

- One or two tornadoes
- Reports of strong winds
- Hail ~ 1", isolated 2"

Short-lived storms

LEVEL 3 'ENHANCED' RISK NUMEROUS SEVERE THUNDERSTORMS ARE POSSIBLE

- A few tornadoes
- Several reports of wind damage
- Damaging hail 1-2"

LEVEL 4 'MODERATE' RISK WIDESPREAD SEVERE THUNDERSTORMS ARE LIKELY

- Strong tornadoes
- Widespread wind damage
- Destructive hail 2"+

LEVEL 5 'HIGH' RISK WIDESPREAD SEVERE THUNDERSTORMS ARE EXPECTED

- Tornado outbreak
- Extreme wind damage
- Destructive hail 2"+

Long-lived & very intense

Days ahead of a severe weather event, meteorologists will share convective outlook graphics. This graphic displays up to five different colors representing risk levels of an upcoming severe weather event.

WATCHES & WARNINGS **FOR SEVERE WEATHER**



ISSUED HOURS AHEAD OF **POSSIBLE STORMS**

ISSUED MINUTES

AHEAD OF IMMINENT STORMS

WATCH

WARNING

SEVERE THUNDERSTORM:

Capable of producing winds of at least 58 mph, 1 inch hail or greater and a tornado

SEVERE THUNDERSTORM WATCH

CONDITIONS ARE FAVORABLE FOR SEVERE STORMS TO DEVELOP

SEVERE THUNDERSTORM WARNING

A SEVERE STORM HAS **FORMED AND IS IMMINENT**

TORNADO:

A violent, rotating column of air with winds ranging from 65 to over 200 mph

TORNADO WATCH

CONDITIONS ARE FAVORABLE FOR TORNADOES TO DEVELOP

TORNADO WARNING

A TORNADO HAS **FORMED AND IS IMMINENT**

FLASH FLOOD:

Caused by heavy or excessive rainfall in a short period of time

FLASH FLOOD WATCH

CONDITIONS ARE FAVORABLE FOR FLASH FLOODING TO OCCUR

FLASH FLOOD WARNING

DANGEROUS FLASH FLOODING IS OCCURING

MULTIPLE **WAYS TO**

RECEIVE WARNINGS!

ACTIONS:

- Remain alert
- Review your severe weather plan
- Monitor weather conditions

ACTIONS:

- Take action immediately!
- Seek shelter in an interior room of a sturdy structure away from windows

HAVE MULTIPLE WAYS TO RECEIVE WARNINGS







NOAA WEATHER RADIO

LOCAL TV & RADIO

OUTDOOR SIRENS







WIRELESS EMERGENCY ALERTS

WEATHER APPS

WHERE TO GO DURING A TORNADO WARNING

- SEEK SHELTER INSIDE IMMEDIATELY IN A BASEMENT OR STORM SHELTER
- IF YOU DON'T HAVE A BASEMENT OR STORM SHELTER, MOVE TO AN INTERIOR ROOM OF A STURDY STRUCTURE ON THE LOWEST LEVEL WITH NO WINDOWS TO THE OUTSIDE
- EXTERIOR ROOMS WITH WINDOWS OR DOORS TO THE OUTSIDE ARE <u>NOT</u> SAFE
- ROOMS ON THE TOP OR SECOND FLOOR ARE NOT SAFE

ADDITIONAL HAZARDS



EARTHQUAKES

EARTHQUAKES IN MISSISSIPPI

Although the number of earthquakes known to have occurred within the state are small, we have been affected by numerous shocks in neighboring states specifically along the New Madrid Seismic Zone.

Northwest Mississippi is at highest risk for impacts from earthquakes along the New Madrid Seismic Zone.



NEW MADRID SEISMIC ZONE IMPACTED AREAS

WHAT TO DO DURING AN EARTHQUAKE

INSIDE:

- **DROP** TO THE GROUND
- **COVER UNDER A TABLE**
- B HOLD ON UNTIL SHAKING STOPS

Stay away from glass, windows and anything that could fall.





COVER! HOLD ON!

OUTSIDE:

- √STAY OUTDOORS
- MOVE AWAY FROM BUILDINGS, STREET LIGHTS, POWER LINES AND BRIDGES

IN A VEHICLE:

- STOP AS QUICKLY AS POSSIBLE AND REMAIN INSIDE YOUR VEHICLE
- ✓ AVOID STOPPING NEAR BUILDINGS, POWER LINES, TREES OR OVERPASSES

3 WINTER WEATHER HAZARDS



EXTREME COLD paired with brisk winds can result in dangerously cold wind chill values and ultimately lead to frostbite and hypothermia.

SNOW is frozen precipitation in the form of ice crystals. The weight of snow can cause roofs to collapse and result in power outages and dangerous roads.





ICE can accumulate when there is freezing rain, which occurs when raindrops freeze on contact with the surface.

PREPARING FOR WINTER STORMS

- STOCK UP ON NON-PERISHABLE FOOD
 Keep a supply of bottled water available also
- MAKE PLANS TO STAY OFF THE ROADS

 If you must drive, make sure you have an emergency supply kit in your car
- WINTER STORM WARNING


PREPARE FOR POWER OUTAGES

Have flashlights with extra batteries on hand, keep your cell phone charged and have blankets to help you stay warm

COLD WEATHER TIPS FOR YOUR PETS

- DURING DANGEROUS COLD, BRING PETS INSIDE!
- IF YOU CAN'T BRING YOUR PETS INSIDE, PROVIDE THEM WITH A WARM SHELTER THAT HAS A SOLID FLOOR, THREE SIDES AND A FLAP DOOR COVERING
- GIVE YOUR PET EXTRA FOOD AND FRESH WATER THAT ISN'T FROZEN

If your pet is whining, shivering or stops moving, bring him/her inside immediately! These are signs of hypothermia.



WINTERIZE YOUR HOME



SEAL WINDOWS & DOORS

Use caulking to seal windows and weather stripping for doors.

/ INSULATE PIPES

Insulate all pipes in laundry room, bathroom and kitchen.

TEST SMOKE ALARMS

House fires pose a risk when alternate heating sources are used.

INSPECT ATTIC INSULATION

If your attic and crawlspaces aren't already insulated, consider installing it.

EXTREME HEAT

A HEAT WAVE IS A PERIOD OF ABNORMALLY HOT AND HUMID WEATHER GENERALLY LASTING MORE THAN TWO DAYS. EXTREME HEAT IS RESPONSIBLE FOR THE HIGHEST NUMBER OF ANNUAL DEATHS AMONG ALL WEATHER-RELATED HAZARDS!

HEAT SAFETY TIPS

LIMIT YOUR TIME OUTSIDE IF POSSIBLE

If you have to be outside for an extended period of time, take frequent breaks in the shade & wear loose clothing



Alana Mever Leave People or Pets in a hot car



REVIEW SIGNS OF HEAT-RELATED ILLNESS

Scan the QR code to learn more about the symptoms and how to treat heat exhaustion and heat stroke



NWS Heat Index Temperature (°F)																	
		80	82	84	86	88	90	92	94	96	98	100	102	104	106	108	110
	40	80	81	83	85	88	91	94	97	101	105	109	114	119	124	130	136
	45	80	82	84	87	89	93	96	100	104	109	114	119	124	130	137	
(%)	50	81	83	85	88	91	95	99	103	108	113	118	124	131	137		
Š	55	81	84	86	89	93	97	101	106	112	117	124	130	137			
Humidity	60	82	84	88	91	95	100	105	110	116	123	129	137				
틸	65	82	85	89	93	98	103	108	114	121	128	136					
	70	83	86	90	95	100	105	112	119	126	134						
Relative	75	84	88	92	97	103	109	116	124	132		*					
at	80	84	89	94	100	106	113	121	129								
8	85	85	90	96	102	110	117	126	135								
2000	90	86	91	98	105	113	122	131								no	AA
	95	86	93	100	108	117	127										
	100	87	95	103	112	121	132										THE STATE OF THE S

Likelihood of Heat Disorders with Prolonged Exposure or Strenuous Activity

Caution Extr

Extreme Caution

Danger

Extreme Danger

HEAT INDEX

THE HEAT INDEX IS WHAT THE TEMPERATURE FEELS LIKE TO THE HUMAN BODY WHEN RELATIVE HUMIDITY IS COMBINED WITH THE AIR TEMPERATURE.



RADIOL&GICAL PREPAREDNESS



GRAND GULF NUCLEAR STATION IN CLAIBORNE COUNTY IS THE LARGEST SINGLE-UNIT NUCLEAR POWER PLANT IN THE COUNTRY

NEARLY 20% OF MISSISSIPPI'S ELECTRICITY IS GENERATED BY THE GRAND GULF NUCLEAR STATION

The plant operates emission-free and prevents about 7 million metric tons of carbon dioxide from being emitted into the atmosphere annually.

WHAT TO DO IN THE CASE OF A NUCLEAR EMERGENCY

PEOPLE WITHIN THE 10 MILE EMERGENCY PLANNING ZONE NEAR THE GRAND GULF NUCLEAR STATION WILL BE NOTIFIED BY SIRENS, TONE-ALERT RECEIVERS AND/OR BROADCASTS ON RADIO OR TV

If you hear a siren, that does NOT necessarily mean that you should evacuate!



FOR EVACUATION ZONE ROUTES & INFO SCAN THE QR CODE

TURN ON THE RADIO TO ONE OF THE STATIONS BELOW AND LISTEN FOR EVACUATION OR SHELTER IN PLACE INSTRUCTIONS

Jackson/VicksburgFM 102.9	NatchezFM 95.1
JacksonFM 99.7	McCombFM 105.7
JacksonAM 620	Port GibsonFM 89.3
JacksonFM 91.3	VicksburgFM 100.5 & AM 1490

AFTER THE STORM



WHAT TO DO AFTER THE STORM

KEY SAFETY TIPS AFTER THE STORM

- STAY OFF THE ROADS UNLESS TRAVEL IS ABSOLUTELY NECESSARY
- IF YOU COME ACROSS FALLEN POWER LINES, STAY BACK AT LEAST 500 FEET AND DO NOT TOUCH THE LINES
- WHEN USING A GENERATOR, KEEP IT OUTSIDE. NEVER RUN A GENERATOR IN THE HOUSE OR GARAGE
- STAY OUT OF DAMAGED BUILDINGS AND WAIT TO RE-ENTER UNTIL IT'S DEEMED SAFE

HELP

WHO TO CALL:

- FOR LIFE-THREATENING SITUATIONS, CALL 911
- CALL YOUR LOCAL EMERGENCY MANAGEMENT AGENCY FOR RESOURCES OR HELP WITH SHELTER NEEDS Phone numbers can be found here: www.msema.org/county-ema/
- THOSE WITH DISABILITIES CAN CALL 'LIFE OF MS' AT 601-969-4009 OR 1-800-748-9398 (V/TDD) FOR HELP



WHAT TO DO IF YOUR HOME IS DAMAGED

- TAKE PICTURES OF THE DAMAGE TO YOUR HOUSE AND ITS CONTENTS FOR INSURANCE PURPOSES
- CALL YOUR INSURANCE AGENT TO BEGIN THE PROCESS OF FILING A CLAIM
- REPORT THE DAMAGE TO LOCAL OFFICIALS:
 - 1 BY PHONE Call your County Emergency Management Agency Phone numbers can be found here: www.msema.org/county-ema/

<u>OR</u>

2 ONLINE - Use MEMA's 'Self Report' tool Find more details about how to self report on the next page



HOW TO SELF-REPORT STORM DAMAGE USING CRISIS TRACK

••••• Go to: msema.org/contact/crisistrack/ STEP 1 Click on the self-reporting link for the STEP 2 county where the damage occurred Select the emergency event that caused STEP 3 the damage from the drop-down menu **HOMEOWNERS: Select 'Residential** STEP 4 Damage' as the type of damage **BUSINESS OWNERS: Select** 'Commercial/Industrial Damage' as the type of damage Follow instructions and proceed to STEP 5 complete the remainder of the form When complete, click the 'Submit' STEP 6 button

MEMA'S SELF-REPORT TOOL SHOULD <u>ONLY</u> BE USED TO REPORT STRUCTURAL DAMAGE TO HOMES AND/OR BUSINESSES

TIPS FOR SUBMITTING DAMAGE PHOTOS

- TAKE PHOTOS FROM EVERY SIDE/ANGLE OF THE STRUCTURE
- MAKE SURE PHOTOS ARE CLEAR AND SHOW STRUCURAL DAMAGE
- FOR A FLOOD, SUMBIT PHOTOS OF THE WATER MARK ON THE WALL
- **DO NOT SUBMIT PHOTOS OF DAMAGE TO FENCES, CARPORTS ETC.**

THIS IS NOT AN APPLICATION FOR ASSISTANCE!

RECOVERY FOLLOWING A DISASTER

Depending on the severity of a disaster and the extent of the damage, federal assistance could become available to homeowners, renters, business owners, local governments and/or certain private nonprofits. However, federal assistance is not guaranteed!

A STEP BY STEP EXPLANATION OF **HOW THE STATE REQUESTS** FEDERAL INDIVIDUAL ASSISTANCE **FOLLOWING A DISASTER** ٦









GOVERNOR SIGNS REQUEST THEN SENDS TO **FEMA & THE PRESIDENT**



10 **PRESIDENT APPROVES**

TYPES OF POSSIBLE FEDERAL ASSISTANCE FOLLOWING A DISASTER



FEMA INDIVIDUAL ASSISTANCE

WHO'S ELIGIBLE:

Individuals and families who sustained loss after a disaster for declared counties

HOW TO BECOME ELIGIBLE:

A Major Disaster Declaration for Individual Assistance must be declared by the President for your county following the disaster.

ASSISTANCE MAY INCLUDE:

- Grants to help pay for temporary housing
- Emergency home repairs
- Uninsured or underinsured personal property losses
- Medical expenses cause by the disaster
- Other serious disasterrelated expenses

2

FEMA PUBLIC ASSISTANCE

WHO'S ELIGIBLE:

Local and state governments as well as certain nonprofits for declared counties

 FEMA can provide up to 75% reimbursement for eligible costs

HOW TO BECOME ELIGIBLE:

A Major Disaster Declaration for Public Assistance must be declared by the President for your county following the disaster.

ASSISTANCE MAY INCLUDE:

- Emergency protective measures
- Debris removal
- Infrastructure repairs or replacement needed due to disaster-related damage

TYPES OF POSSIBLE FEDERAL ASSISTANCE FOLLOWING A DISASTER



SBA HOME DISASTER LOANS

WHO'S ELIGIBLE:

Homeowners/renters who sustained damage & live in an SBA disaster-declared county.

HOW TO BECOME ELIGIBLE:

The Small Business

Administration must approve a disaster declaration for your county following the disaster.

HOW CAN THE LOAN BE USED?

Can be used to repair or replace disaster-damaged real estate and/or personal property

LOAN AMOUNT LIMITS:

Up to \$200,000 for repair/replacement of real estate and up to \$40,000 for personal property



WHO'S ELIGIBLE:

Businesses and private nonprofits that sustained damage in an SBA disaster declared county.

HOW TO BECOME ELIGIBLE:

The Small Business

Administration must approve a disaster declaration for your county following the disaster.

HOW CAN THE LOAN BE USED?

Can be used to repair or replace disaster-damaged property owned by the business including real estate and inventories

LOAN AMOUNT LIMITS:


Up to \$2 million for businesses and private nonprofits

Visit: sba.gov/funding-programs/disaster-assistance for more information

CONTACTS



IMPORTANT CONTACT INFORMATION





DISASTER SUPPLY KIT CHECKLIST

3 gallons of water per person
Peanut butter
Dried or canned meats
Crackers
granola bars/dry cereal
Canned food
- Flashlight & batteries
Pet food
First aid kit
Hygiene Items

ADDITIONAL DISASTER SUPPLY KIT ITEMS

_ weather radio
Extra cash
Copies of medical, home & car insurance documents
car insurance documents
Birth certificates
Social security card
marriage license
Passport
· ·
waterproof bag for
waterproof bag for important documents
•
Can opener
'



MISSISSIPPI EMERGENCY MANAGEMENT AGENCY



PREPARING FOR TOMORROW'S DISASTERS TODAY

